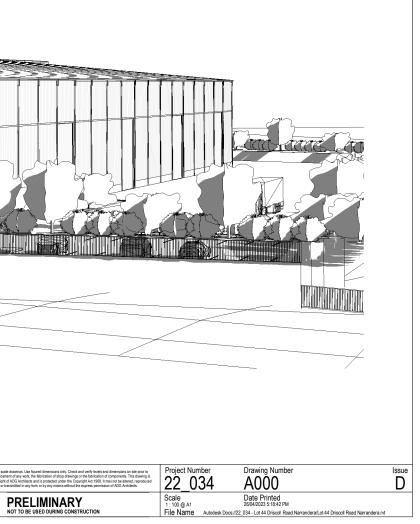
## **PROPOSED WORKSHOP**

LOT 70 DROVERS ROAD NARRANDERA

A000 A001   A001 A002   A003 A100   A101 A101   A103 A200   A300 A300	NGS SCHEDULE						
	26.04.2023 JS JS 12.04.2023 JS JS 20.02.2023 NS JS 00.02.2023 NS JS Date Auth Chk	n s s s s s s s s s s s s s s s s s s s	Project PROPOSED WORKSHOP	Client M&M BHULLAR INVESTMENTS PTY LTD	Location LOT 70 DROVERS ROAD NARRANDERA	Drawing COVER PAGE	Do not scale drawings. Use four commercement of any work, the fa the copyride to ADG Architects and or transmitted in any form PRELI NOT TO BE US



## CONCEPT DATA

## SITE CONSTRAINTS:

SITE AREA (AFTER SUBDIVISION) 36,268 m² NEW PROPOSED LOT 70

PREVIOUS LOT / DP (BEFORE SUBDIVISION)

LOT 70 DP 1288793

400 ha

BIODIVERSITY

PATERSON PLACE NARRANDERA 2700

C2 - Environmental Conservation IN1 - General Industrial

CLASSIFIED ROAD ADJACENT

THIS PROPERTY MAY BE LOCATED NEAR ELECTRICAL INFRASTRUCTURE AND COULD BE SUBJECT TO REQUIREMENTS LISTED UNDER ISEPP CLAUSE

THIS PROPERTY MAY BE LOCATED NEAR HIGH PRESSURE PIPELINES AND COULD BE SUBJECT TO REQUIREMENTS

LISTED UNDER ISEPP CLAUSE 66C. PLEASE CONTACT THE RELEVANT CONSENT AUTHORITY FOR MORE INFORMATION.

45. PLEASE CONTACT ESSENTIAL ENERGY FOR MORE INFORMATION.

VEGETATION BUFFER VEGETATION CATEGORY

ADDRESS (BEFORE SUBDIVISION)

LAND ZONING

MINIMUM LOT SIZE

TERRESTRIAL BIODIVERSITY BIODIVERSITY 1.5 M BUFFER AROUND CLASSIFIED ROADS BUSHFIRE PRONE LAND

LAND NEAR ELECTRICAL INFRASTRUCTURE

LAND NEAR HIGH PRESSURE PIPELINES

AREA SCHEDULE

OFFICE	504 m²
WORKSHOP 1	4244 m²
WORKSHOP 2	4244 m²
WORKSHOP 3	3364 m²
WORKSHOP 4	3364 m²
TOTAL GFA:	15719 m <sup>2</sup>

PROPOSED GFA 15,719 m<sup>2</sup>

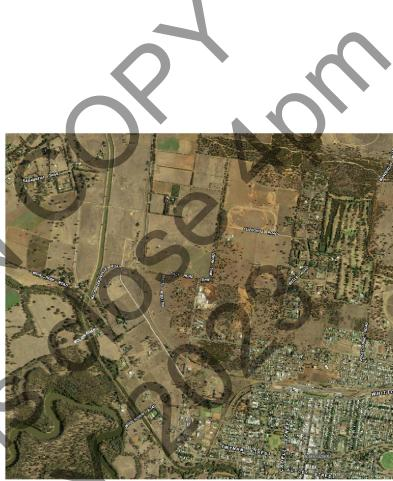
PROPOSED FSR 0.44 : 1

PROPOSED:

PROPOSED PARKING 100 CAR SPACES (6 ACCESSIBLE CAR SPACES INCLUDED)

AREA SCHEDULE - LANDSCAPE

DPOSED LANDSCAPE : 9% OF TOTAL SITE AREA SITE COVERAGE : 42 % OF TOTAL SITE AREA XCLUDING DRIVEWAY ACCESS AND PARKING



LOCATION MAP





Drawing CONCEPT DATA Do not scale drawings. Use figure commencement of any work, the fa te copyright of ADG Architects and or transmitted in any form PRELI

sbricktion of shop drawings or the technication of components. This drawing is is protected under the Copyright Act 1968. It may not be altered, reproduced or by any means without the express permission of ADG Architects.	22_0	34 A001
MINARY	Scale 1:100 @ A1	Date Printed 26/04/2023 5:18:43 PM
ED DURING CONSTRUCTION	File Name	Autodesk Docs://22_034 - Lot 44 Driscoll Road Narrandera/Lot 44 Driscoll Road Narrandera.

Drawing Number

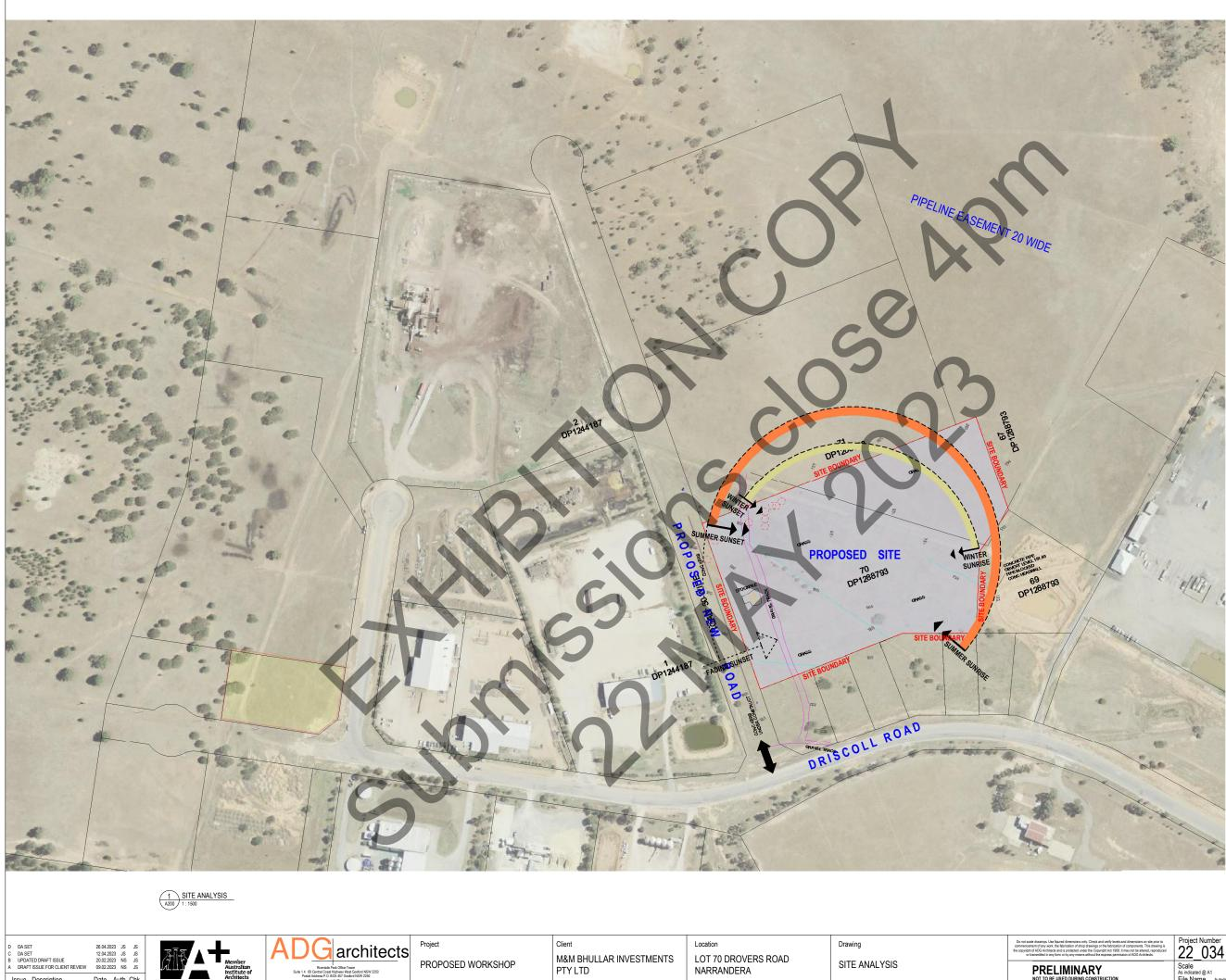
on site prior to Project Number

LOT 77 DP 1284982

(BEFORE SUBDIVISION)



NORTH



Date Auth Chk

SITE ANALYSIS LEGEND

SITE

36,268 m² **NEW PROPOSED LOT** 70 - DP 1288793

PREVIOUS LOT / DP (BEFORE SUBDIVISION)

LOT 77 DP 1284982

SYMBOL LEGEND



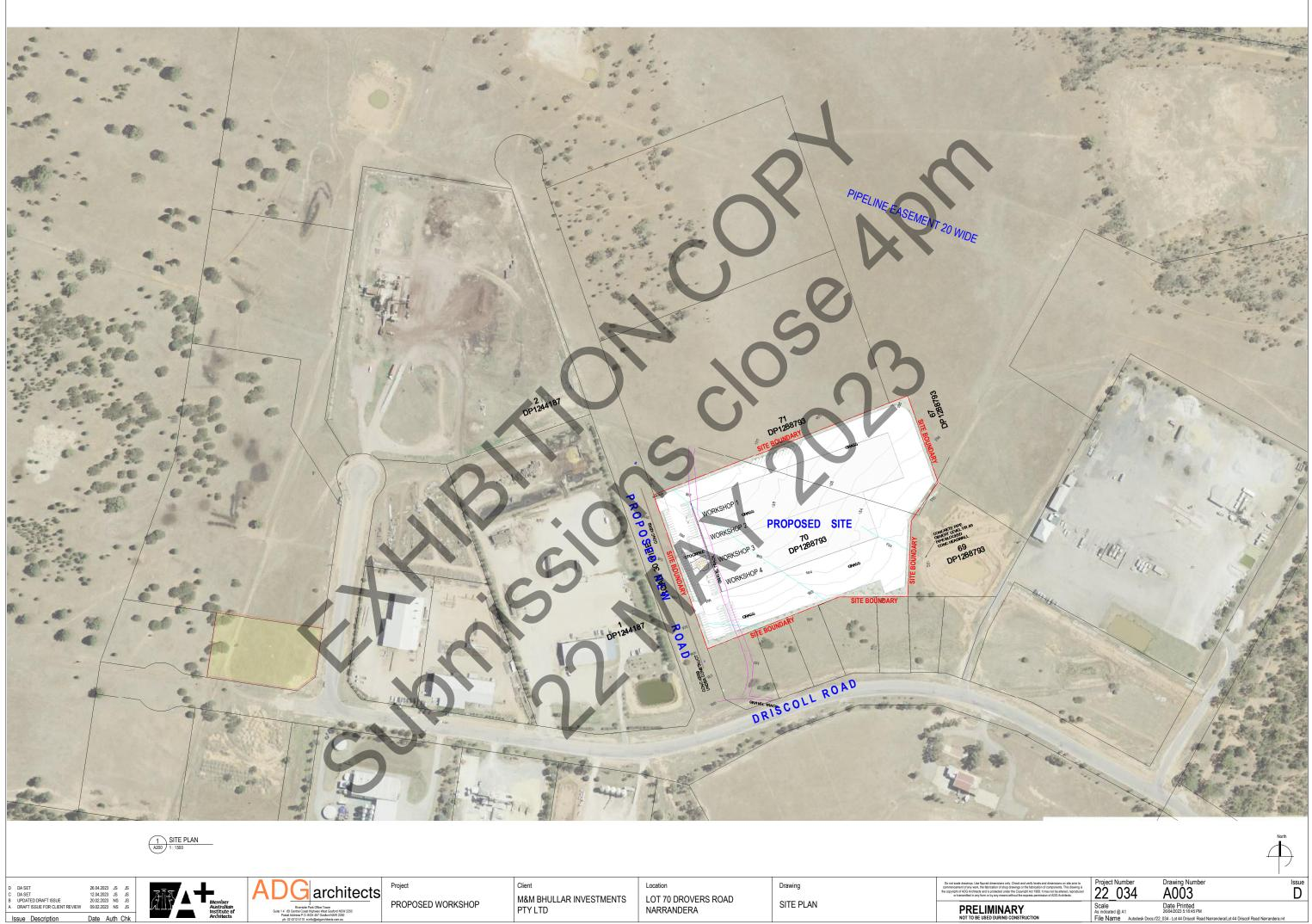
ACCESS POINT

VEGETATION - TO BE REMOVED

North (lssue D


Scale As indicated @ A1 File Name





Date Auth Chk

$\rightarrow$	
ls	su



Member Australian Institute of Architects ī — Issue Description Date Auth Chk

PROPOSED WORKSHOP

Suite 1.4 6

M&M BHULLAR INVESTMENTS PTY LTD

LOT 70 DROVERS ROAD NARRANDERA

GROUND FLOOR PLAN

PRELIMINA




sions only. Check and verify levels and dimensions on site prior to of shop drawings or the fabrication of components. This drawing is sted under the Copyright Act 1968. It may not be altered, reproduced means without the express permission of ADG Architects.	22_03
NARY	Scale

Date Printed 26/04/2023 5:19:06 PM As indicated (gr A 1 ----File Name Autodesk Docs://22\_034 - Lot 44 Driscoll Road Na

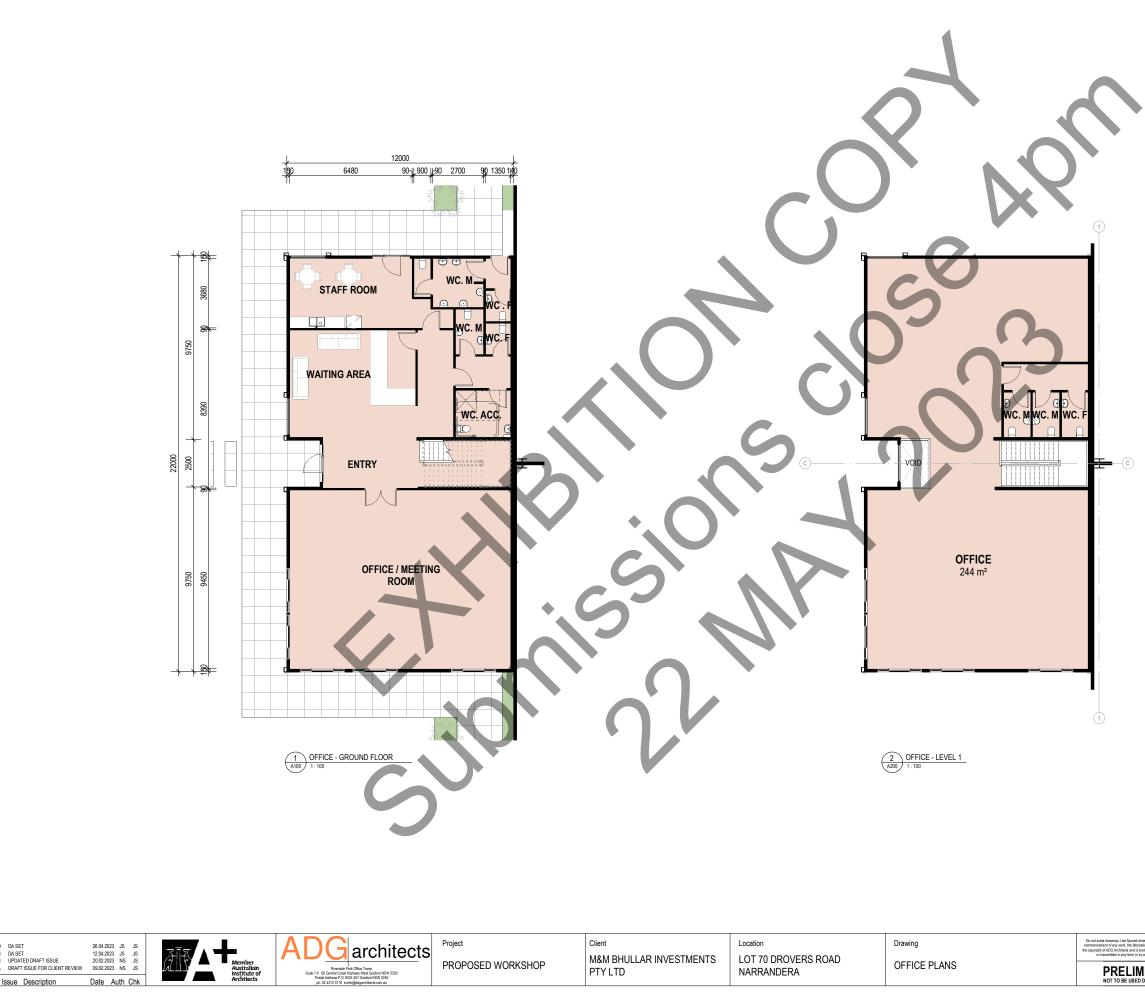
Drawing Number

A100





Check and verify levels and dimensions on site prior to awings or the fabrication of components. This drawing is the Copyright Act 1968. It may not be altered, reproduced thout the express permission of ADG Architects.	Project Number 22_034	Drawing Number A101
ONSTRUCTION	Scale As indicated @ A1 File Name Autodesk Docs://2	Date Printed 26/04/2023 5:19:10 PM 22_034 - Lot 44 Driscoll Road Narrandera/Lot 4-




North	5
	Issu

dimensions only. Check and verify levels and dimensions on site prior to ication of shop drawings or the fabrication of components. This drawing is protected under the Copyright Art 2018. It may not be altered, reproduced by any means without the express permission of ADG Architects.	Project Num	<sup>nber</sup> 34	Drawing Number A103	D D
VIINARY	Scale 1:100@A1 File Name	Autodesk Docs://22	Date Printed 26/04/2023 5:19:12 PM 034 - Lot 44 Driscoll Road Narrandera/Lot 44 Driscoll Road Narrandera.rvt	
	1 10 110			







Date Auth Chk

unsions only. Check and verify levels and dimensions on site prior to on of shop drawings or the fabrication of components. This drawing is exted under the Copyright Act 1968. It may not be altered, reproduced ny means without the express permission of ADG Architects.	Project Number 22_034	Drawing Number A300	D D
INARY URING CONSTRUCTION	Scale 1:500 @ A1 File Name Autodesk Docs://22	Date Printed 26/04/2023 5:19:19 PM _034 - Lot 44 Driscoll Road Narrandera/Lot 44 Driscoll Road Narrandera.rvt	

